

X


X

## TAX MAP

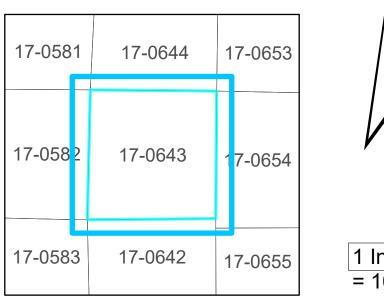
17-0643

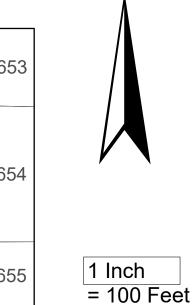
Plot Date: October 07, 2020

## Legend



## Reference Area:





DISCLAIMER NOTE: This map is prepared for the inventory of real property found within this jurisdiction and is compiled from aerial photography, recorded deeds, plats, and other imagery, data and public records. Users of this map are hereby notified that the aforementioned primary public information sources should be consulted for verification of the information contained on this map. This jurisdiction, and the mapping companies involved in preparing it, assume no legal

Coordinate System based on Georgia State Plane System. West Zone - NAD83

